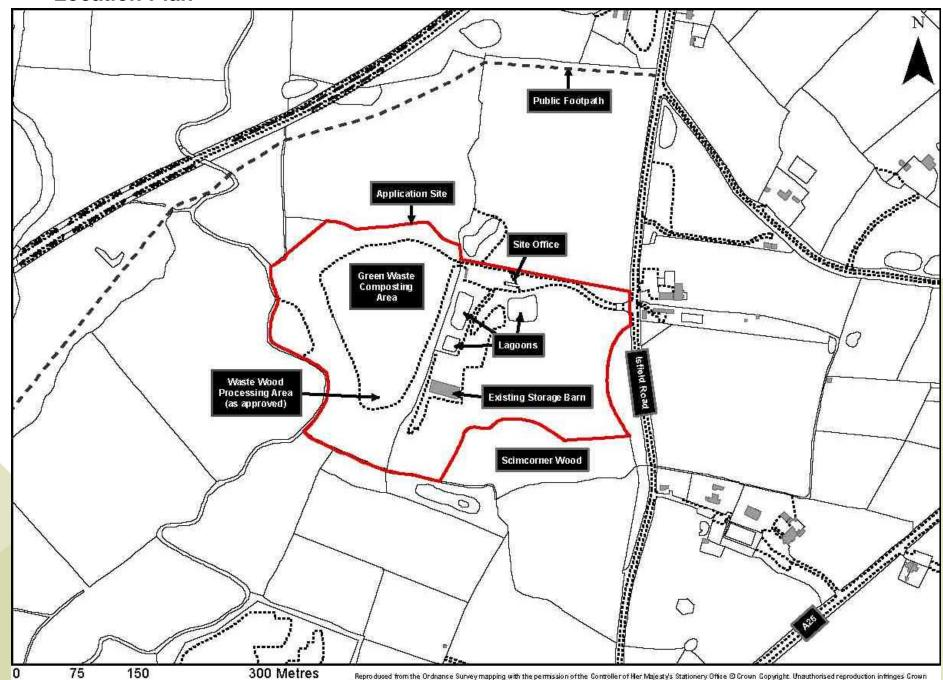
WD/782/CM

KPS Boathouse Farm, Isfield Road, Isfield

The continued use of land for green waste composting and wood waste processing, including an increased through-put for up to 10,000 tonnes per annum of waste wood and the relocation of the waste wood processing area including an extension to the existing storage building and yard area, the replacement and relocation of the existing overflow pond (no.3) with a reed bed system and the repositioning of the earth bunds at the southern and eastern boundaries of the site.



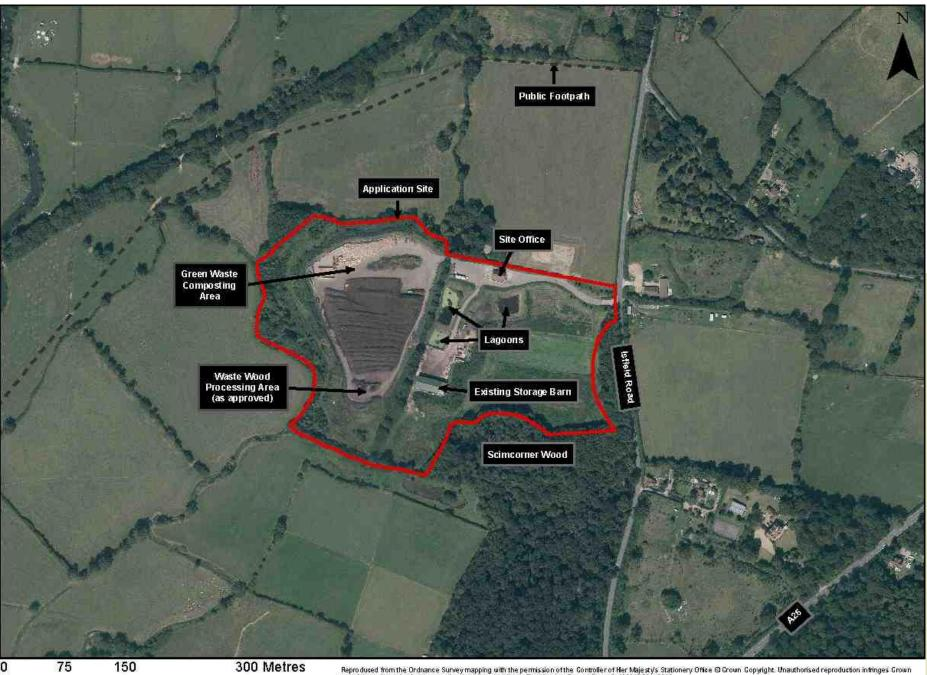
Location Plan



Reproduced from the Ordnance Survey mapping with the permission of the Controller of Her Majesty's Stationery Office 🛛 Crown Copyright. Unauthorised reproduction infringes Crown copyright and may lead to prosecution or civil proceedings. East. Sussex County Council, 100019601, 2016

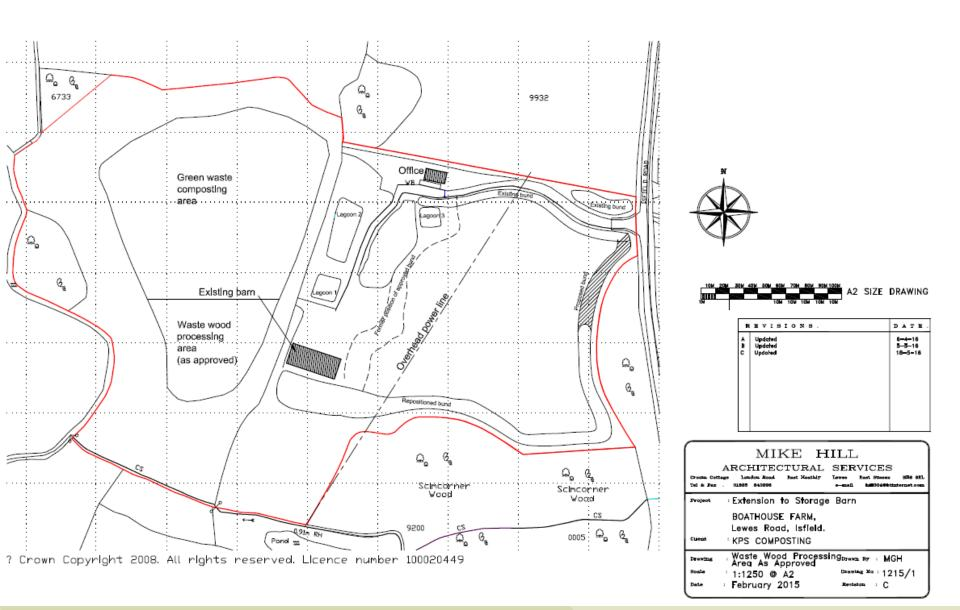
2

Location Plan

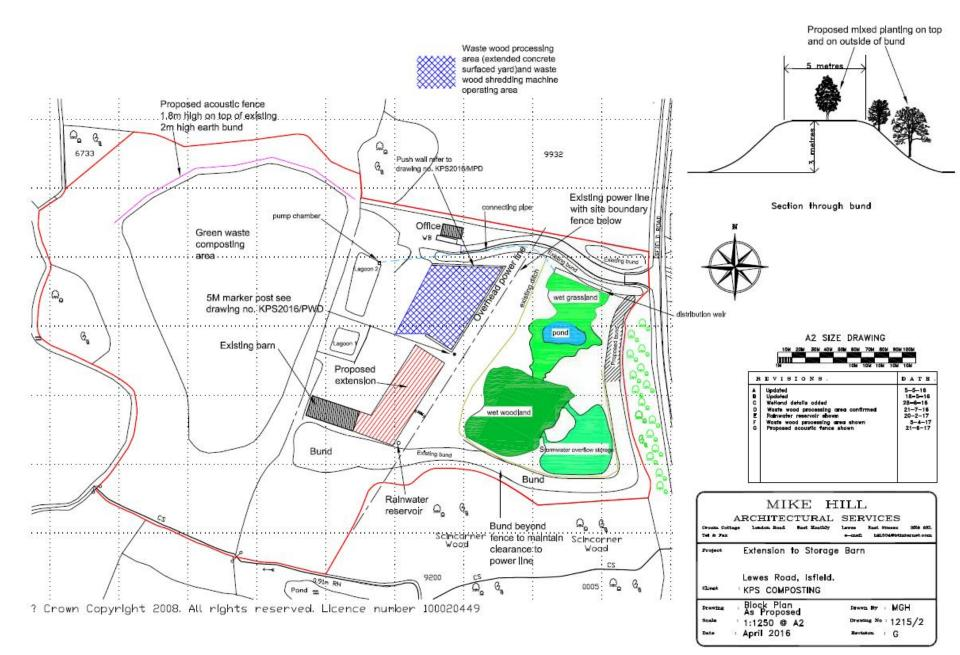


Reproduced from the Ordnance Survey mapping with the permission of the Controller of Her Majesty's Stationery Office 🛛 Crown Copyright. Unauthorised reproduction infringes Crown copyright and may lead to prosecution or civil proceedings. East Sussex County Council, 100019601, 2016

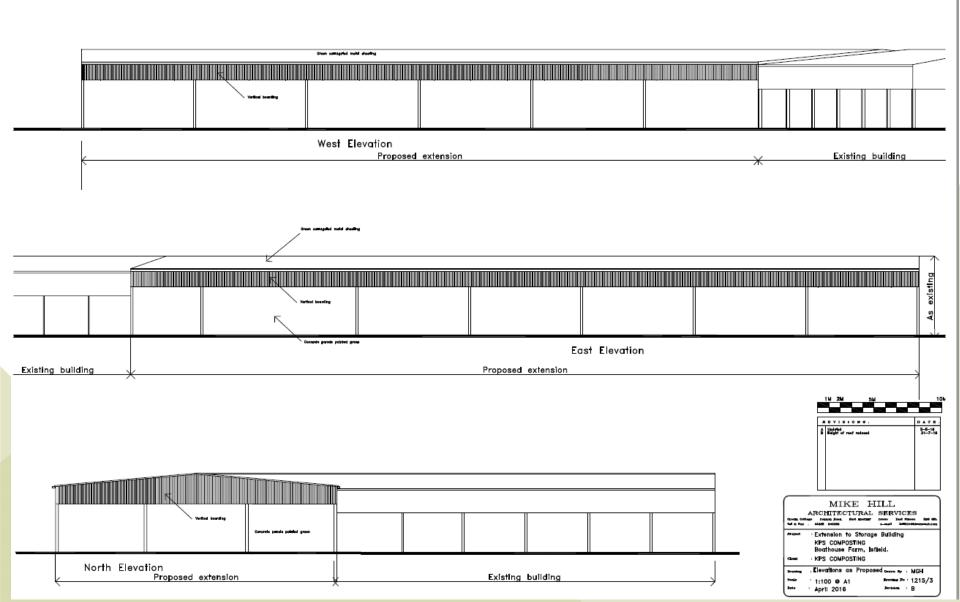
Existing Site Layout



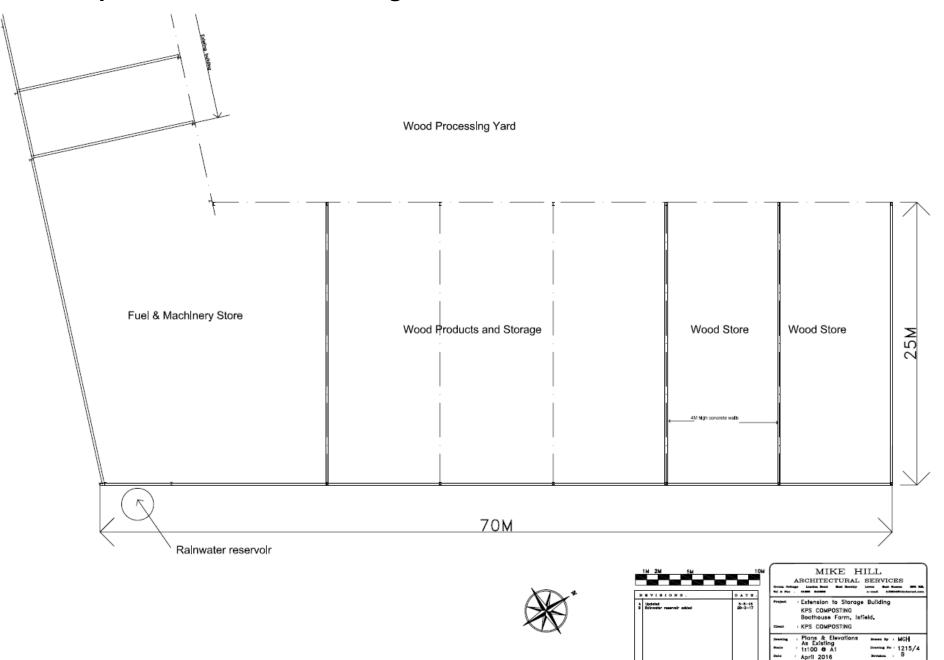
Block Plan – As Proposed



Proposed Extension to Storage Barn - Elevations



Proposed Extension to Storage Barn – Floor Plan



Views of the application site entrance from Isfield Road







View from internal access track of the application site entrance off Isfield Road

9

View from site entrance off Isfield Road, looking along internal access track on the northern boundary of the application site

eastsussex.gov.uk

10 View looking south-west across the site from the top of the soil bund at the application site access



View of site office and mess facilities located on northern site boundary ¹¹

kps






View of existing waste wood operations to the north of the active green ¹² waste composting area, on the northern site boundary



View of waste wood processing machinery including waste wood shredder ¹³ and screener



View of the central area of the site, looking south towards the existing storage ¹⁴ barn



View looking north within the central section of the site towards the proposed ¹⁵ area for the processing of waste wood



View of boundary push walls currently in use on the site for the storage of ¹⁶ wood material



View looking south-east from the green waste composting area towards the ¹⁷ existing dry product storage barn



View of plant and equipment currently stored in the open within the central ¹⁸ section of the site





View from application site access looking south towards the area of the proposed wetland treatment system



View looking east from the central section of the site towards the area of the proposed wetland treatment system





Views of the northern site boundary from the public footpath to the north of the site.





Further view from the public footpath to the north of the site, looking north-east towards the location of the active green waste composting area



View from outside the site towards the western site boundary



View of eastern site boundary from Isfield Road



View of approach to the site from the north looking towards the application site entrance 24

Further view of Isfield Road to the north of the application site entrance

eastsussex.gov.uk



View from Isfield Road looking north towards the application site entrance and eastern site boundary



View of the Junction of the Isfield Road with the A26 looking north.



WD/782/CM

KPS Boathouse Farm, Isfield Road, Isfield

The continued use of land for green waste composting and wood waste processing, including an increased through-put for up to 10,000 tonnes per annum of waste wood and the relocation of the waste wood processing area including an extension to the existing storage building and yard area, the replacement and relocation of the existing overflow pond (no.3) with a reed bed system and the repositioning of the earth bunds at the southern and eastern boundaries of the site.

